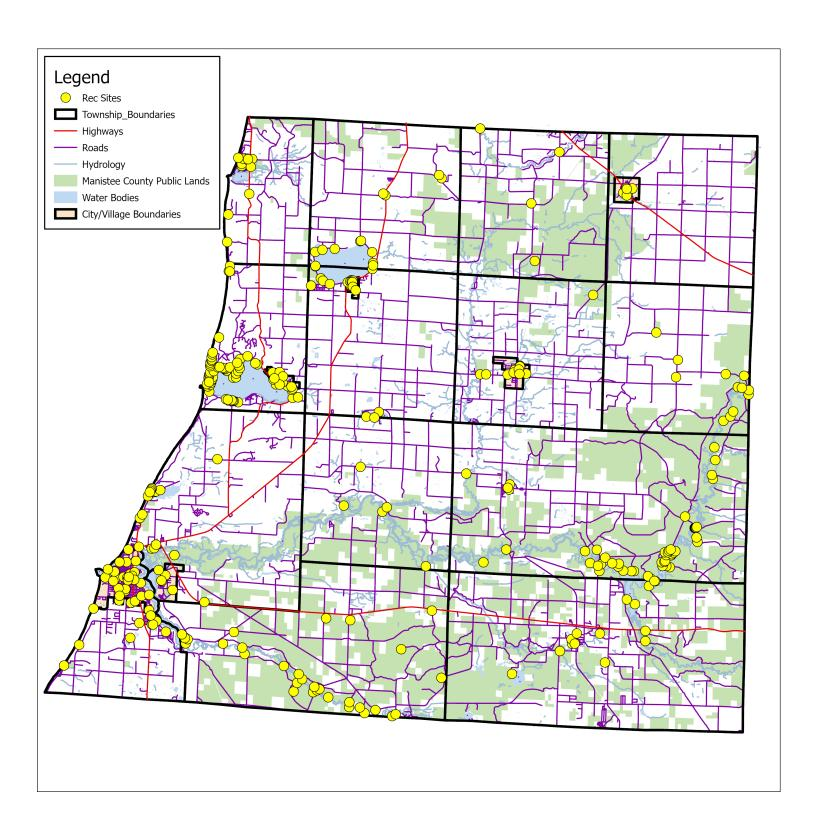
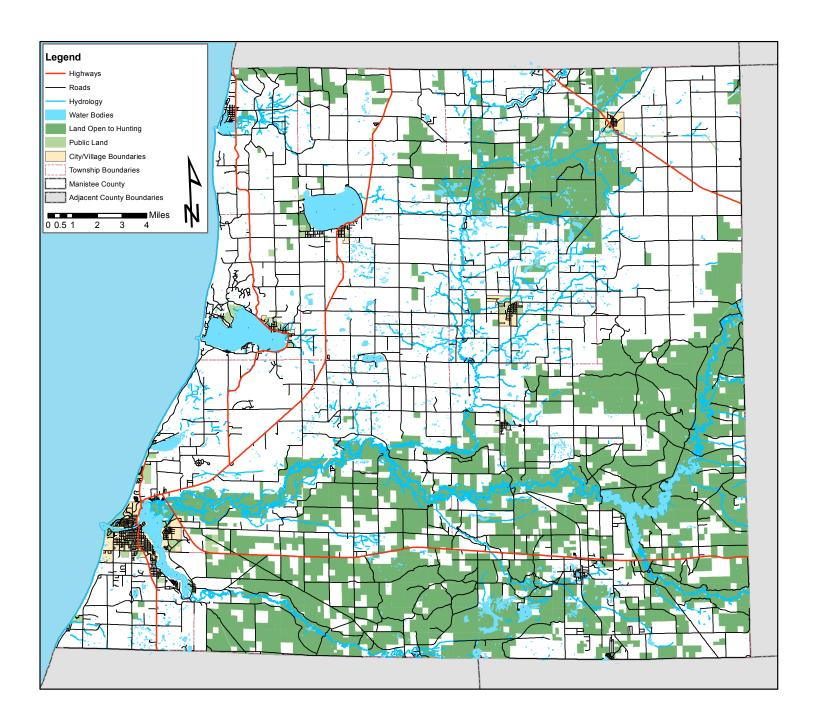
Map C-1 - Public Recreation Sites

All public recreation sites within Manistee County are displayed on Map C-1.



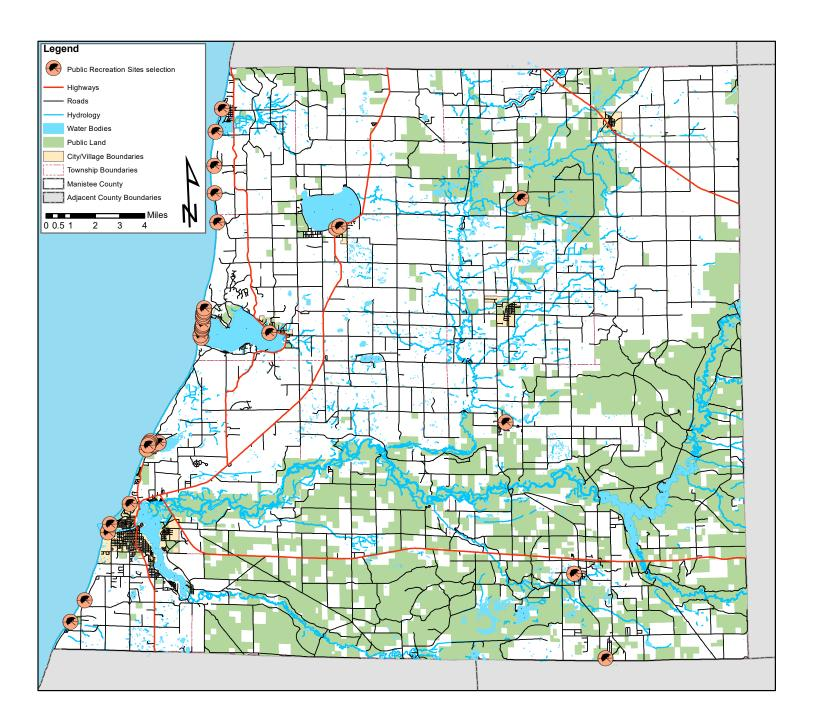
Map C-2 - Public Lands Open to Hunting

All public lands which are open to hunting are displayed on Map C-2.



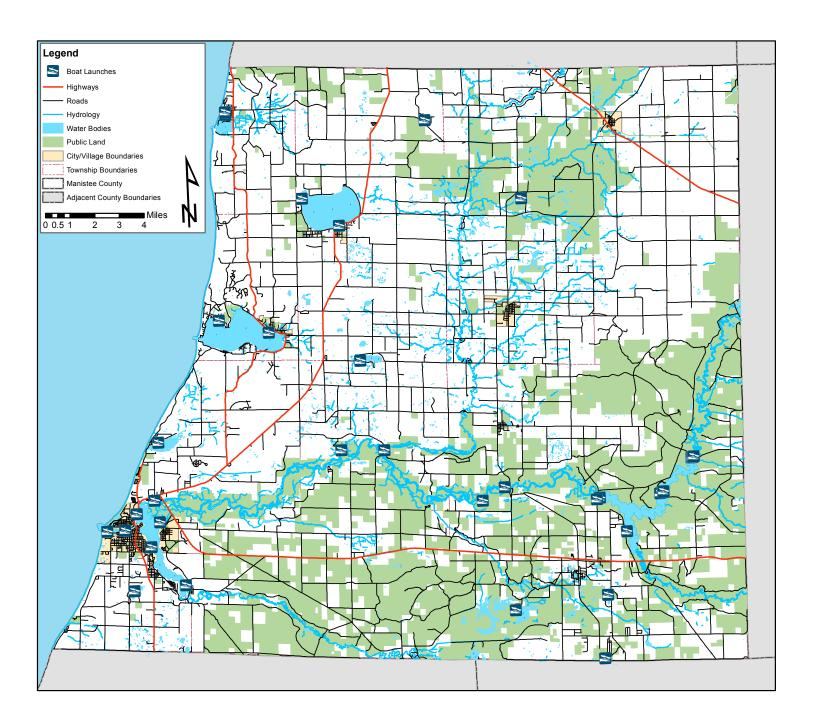
Map C-3 - Public Beach Access Sites

All public beach access locations are displayed on Map C-3.



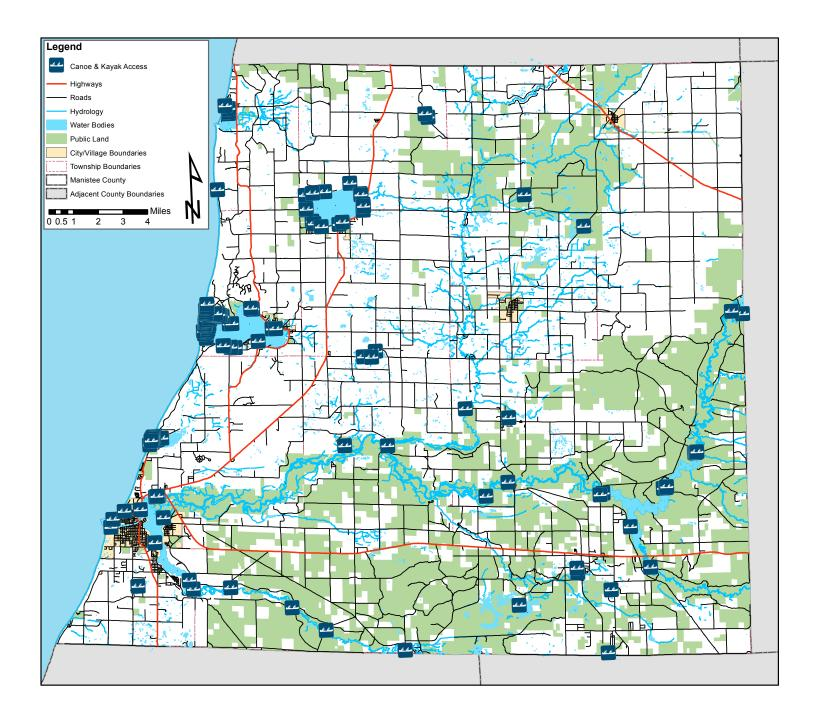
Map C-4 - Public Boat Launch Sites

All public boat launch locations are displayed on Map C-4.



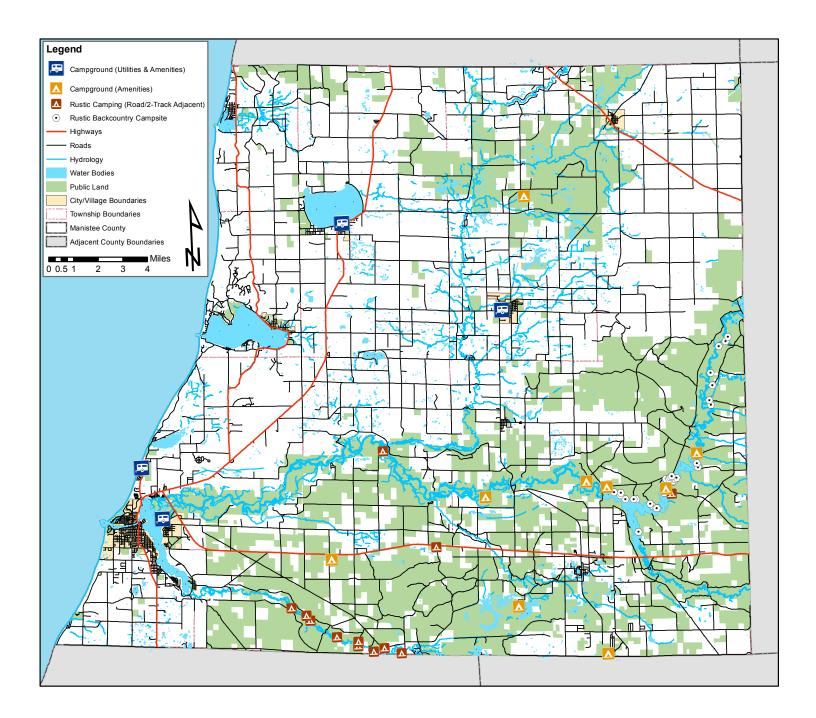
Map C-5 - Public Canoe and Kayak Access Sites

All public canoe and kayak access locations are displayed on Map C-5.



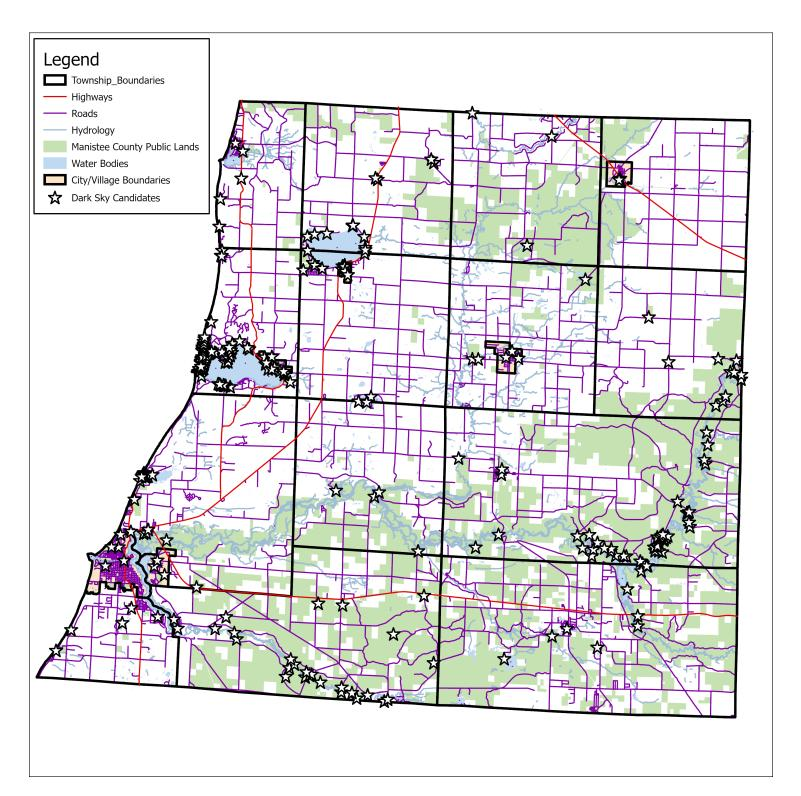
Map C-6 - Public Campgrounds and Camping Sites

All public ccampground and camping locations are displayed on Map C-6.



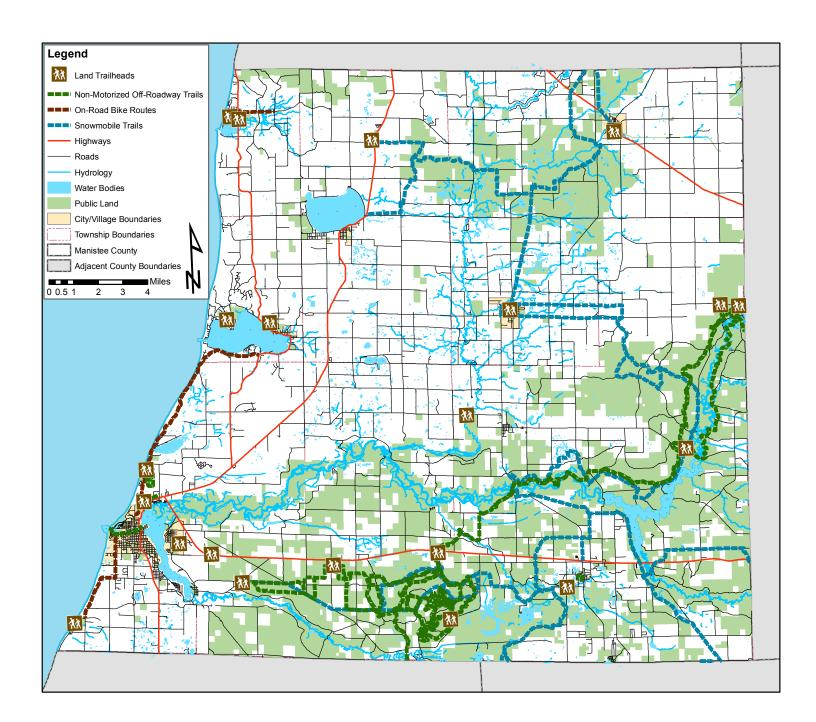
Map C-7 - "Dark Sky" Candidate Locations

All recreation sites that don't have lighting on site are displayed on Map C-7. These sites should be further investigated after dark to identify if light pollution from neighboring areas impacts hy viewing. Dark skay candidate locations should then be narrowed down to identify potential night sky viewing areas.



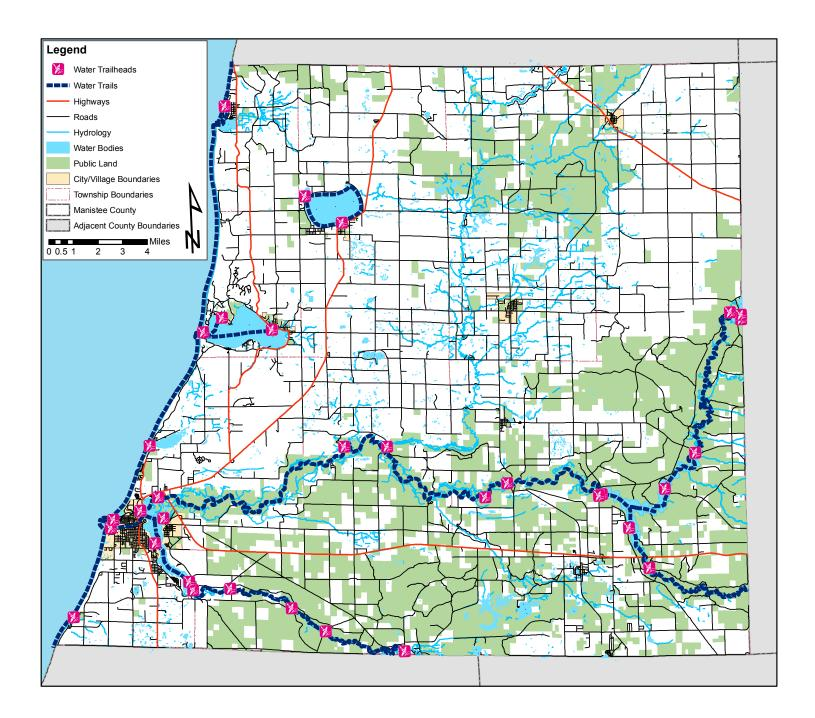
Map C-8 - Land Trails and Trailheads

All land trails and trailheads are displayed on Map C-8. Further trail information can be found in Chapter 3.

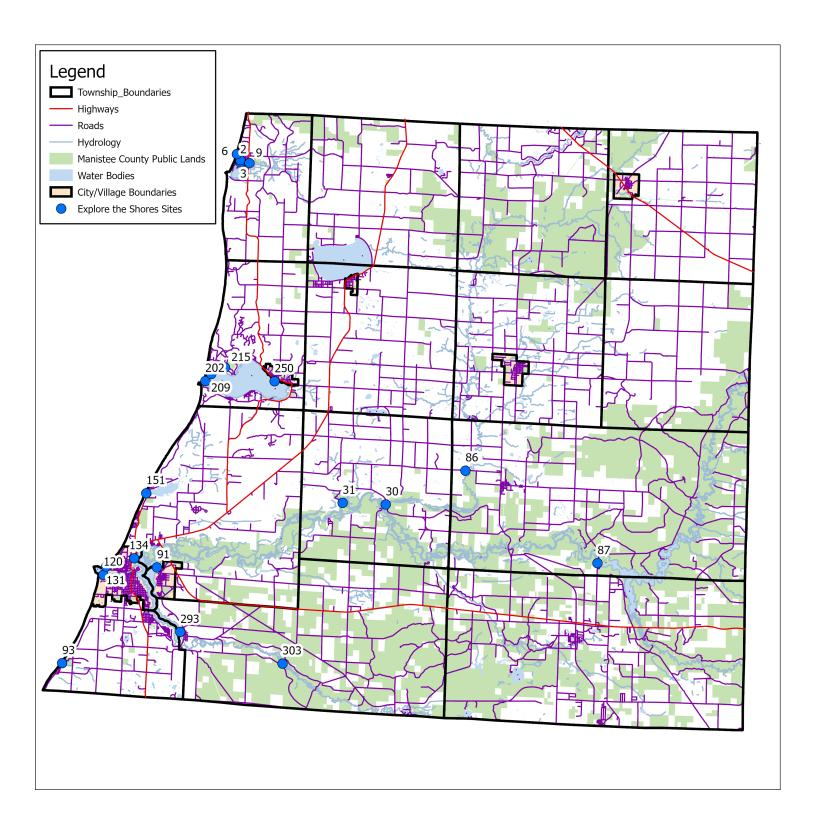


Map C-9 - Water Trails and Trailheads

All water trails and trailheads are displayed on Map C-9. Further trail information can be found in Chapter 3.



Map C-10 - Explore the Shores Program Sites



This page intentionally left blank

This page intentionally left blank