

600 E Front Street, Suite 104, PO Box 506 Traverse City MI 49685-0506 (231) 929-5000 ● 1-800-692-7774 ● FAX (231) 929-5012 traversetransportation.org



The mission of the Traverse Transportation Coordinating Initiative (TTCI) is to provide coordinated leadership and direction for the development and conduct of the continuing, cooperative & comprehensive transportation planning process for the Traverse City urban area.

TTCI Board AGENDA Tuesday, November 21, 10:00am

Michigan Works! NWNW Conference Room

1209 S. Garfield, Traverse City

Call Meeting to Order

- A. Roll Call
- B. Approval of the Agenda
- C. Conflict of Interest
- D. Public Comments
- E. Consent Calendar (The purpose of the Consent Calendar is to expedite *business* by grouping non-controversial items together to be dealt with by one Board motion without discussion. Any member of the Board, staff or the public may ask that any item on the Consent Calendar be removed and placed elsewhere on the agenda for full discussion. Such requests will be automatically respected. If any item is not removed from the Consent Calendar, the action noted in parentheses on the agenda is approved by a single Board action adopting the Consent Calendar):
 - a. TTCI September Board Minutes (attached)
 - b. TTCI October Technical Committee Minutes (attached)
 - c. TTCI November Executive Committee Minutes (attached)

F. FY 2018 Work Plan

- a. MDOT Work program
 - i. Title VI plan
 - ii. Multi-modal facility inventory
- b. Local Work program
 - i. Access Management Assessment (action requested)
 - ii. Master Street Plan

G. New Business

- a. 2018 TTCI dues (action requested)
- b. 2018 Transportation event discussion
- c. MPO presentation/2020 Census update/Rural Task Force meetings

H. Transportation Implementing Agency Updates

- a. City of Traverse City
- b. MDOT
- c. BATA
- d. Grand Traverse County Road Commission
- e. Leelanau County Road Commission
- I. Board Members Comments / Discussion of future agenda
- J. Public Comments
- K. Adjourn

Traverse Transportation Coordinating Initiative (TTCI)

The mission of the Traverse Transportation Coordinating Initiative (TTCI) is to provide coordinated leadership and direction for the development and conduct of the continuing, cooperative & comprehensive transportation planning process for the Traverse City urban area.

Tuesday, September 19, 2017

Draft - MEETING MINUTES - Draft

Call to Order

J. Cook, Vice Chair TTCI, called the meeting to order at 10:05 a.m. on Tuesday, Sept 19, 2017, at the Northwest Michigan Works! conference room.

Roll Call

J. Cook said there was a quorum.

Board Present: Jim Cook, (GT County Road Commission); Kelly Dunham, (Bay Area Transit Authority); Chuck Korn (Garfield Township); Tom Mair (GT County Board of Commissioners); Jeff Shaw, (Elmwood Township)Dan Wagener (Leelanau Road Commission); Jay Zollinger (Acme Township).

Board Absent: Jim Carruthers (Traverse City); Beth Friend, (East Bay Township); Patty O'Donnell (MDOT).

Others present: Mike Woods, Denise Culman, Tom Slater.

Agenda:

J. Cook asked if there needed to be any changes to the agenda. After hearing none, J. Cook asked for a motion to accept the agenda as presented.

Motion by C. Korn, support by J. Zollinger to approve the agenda presented. Motion carried.

Conflict of Interest

No conflict indicated.

Public Comment

No public comment.

Consent Calendar

- J. Cook asked if there were any questions on the Consent Calendar, or anything that needed to be removed. No comments were made, so he asked for approval of the Consent Calendar.
 - a. TTCI May Board Minutes
 - b. TTCI August Technical Committee Minutes

Motion by C. Korn, support by J. Shaw to approve the Consent Calendar. Motion carried.

FY 2017 Work Plan

- a. MDOT Data Review
 - i. Model Data Review
 - The goal is to get a finalized list submitted and subsequently approved by MDOT by the end of the calendar year.
 - ii. 2018 Unified Work Program
 - MDOT approved \$3,000 additional in SPR funding for FY18 to include a federally required Title VI plan.
 - Gathering and reviewing employment data by geography for the purposes of updating the regional model will roll over into the FY18 work program.

Motion by C. Korn, support by J. Zollinger to accept the 2018 Unified Work Program. Motion carried.

- b. Local Work program
- i. DRAFT Access Management Assessment
 - Mr. Woods stated that there are a few more items he would like to include in the AM
 assessment, including transit stop locations and regional implementation tools before
 requesting the Board take action for acceptance.
- ii. 2018 TTCI Work Program Master Street Plan
 - Mr. Woods stated that the Technical committee is proposing the use of a conceptual plan called a master street plan that links the decision-making of both land use and transportation and looks at the potential impact of planned areas on the multi-modal transportation system.
 - Mr. Zollinger recommended including information in the plan that looks at fire and emergency ingress/egress and issues with enformcement.
 - Mr. Korn would like to see language on the enforcement of land development rules in the Plan.

Motion by C. Korn, support by J. Zollinger to approve the 2018 Local Work Program. Motion carried.

New Business

- a. Proposed FY 2018 meeting schedule
 - Mr. Woods stated that the Technical committee will continue to rotate venues for meetings in order to increase visibility and encourage participation throughout the region.
 Motion by J. Zollinger, support by T. Mair to approve the 2018 meeting schedule with changes. Motion carried.

Transportation Implementing Agency Updates

- a. City of Traverse City
 - NA
- b. MDOT
 - NA
- c. BATA
 - Planning is going forward on a new downtown loop
- d. Grand Traverse County Road Commission
 - Completed \$11 million in projects countywide for FY17. South Airport Rd at logans landing is scheduled for 2018 intersection improvements
- e. Leelanau County Road Commission
 - Completed 48 miles of road improvements. Looking to fill positions, specifically equipment operators and mechanics.

Board Members Comments/Discussion of future agenda

- Elmwood Twp. Has put out a RFP for engineering services to analyze re-routing M-22 to the current TART right of way.
- Garfield Twp is looking to extend Buffalo Trail as part of the overall non-motorized trail system.

Public Comments

No public comment.

<u>Adjourn</u>

No further business was brought forth. J. Carruthers adjourned the meeting at 11:28 a.m.

NEXT SCHEDULED MEETING: Tuesday, November 21, 2017

Respectfully submitted,

Denise Culman

Denise Culman

Traverse Transportation Coordinating Initiative (TTCI)

#	Attendance 🗸	First	Last	Sponsoring Agency	Roll Call Vote agenda #	Roll Call Vote agenda #	Roll Call Vote agenda #
1	excused	Jim	Carruthers	Traverse City			
2	✓	Jim	Cook	GT County Road Commission			
3	✓	Kelly	Dunham	Interim for BATA			
4	✓	Chuck	Korn	Garfield Township			
5	✓	Tom	Mair	GT County Board of Commissioners			
6	excused	Beth	Friend	East Bay Township			
7		Patty	O'Donnell	MDOT			
8	✓	Jeff	Shaw	Elmwood Township			
9	✓	Dan	Wagner	Leelanau Road Commission			
10	✓	Jay	Zollinger	Acme Township			
				Alternate			
1		Richard	Lewis	Traverse City			
2		Jim	Johnson	Grand Traverse Road Commission			
3		Rick	Liptak	MDOT			
4		Brian	Vandenbrand	Garfield Township			
				Others			
1	√	John	Sych	Grand Traverse County			
2	V	Mike	Woods	Networks Northwest			
3	✓	Denise	Culman	Networks Northwest			
4	✓	Tom	Slater	Videographer			
5	✓	Chris	Heinz	Guest- TC resident			
6	✓	John	Nelson	Guest			
7							
8							
9							
10							

TTCI By-Laws approved August 18, 2015

Section 2. Quorum. A quorum shall be required before any formal action can be taken on agenda items. The presence of a simple majority of the current active voting members (members as defined in Article III, Section 4) shall constitute a quorum for the purpose of conducting business. Active voting members are those duly appointed representatives whose membership dues were paid in the prior budget year.

<u>Section 4.</u> <u>Voting Members.</u> Voting members shall consist of one member from each of the following:

City of Traverse City Charter Township of Garfield (G.T. County)

Charter Township of Elmwood (Leelanau Co.) Charter Township of East Bay (G.T. County)

Acme Township (G.T. County)

Grand Traverse County Board of Commissioners

Leelanau County Road Commission Grand
Michigan Department of Transportation

Grand Traverse County Road Commission

Bay Area Transportation Authority

Date: September 19, 2017



600 E Front Street, Suite 104, PO Box 506 Traverse City MI 49685-0506 (231) 929-5000 ● 1-800-692-7774 ● FAX (231) 929-5012 traversetransportation.org



The mission of the Traverse Transportation Coordinating Initiative (TTCI) is to provide coordinated leadership and direction for the development and conduct of the continuing, cooperative & comprehensive transportation planning process for the Traverse City urban area.

TTCI Technical Committee Meeting Minutes Thursday October 19, 1:30pm

East Bay Township Hall 1965 N. Three Mile Road

- 1) Roll Call
 - See attached attendance sheet
- 2) Approval of Agenda/Meeting Minutes
 - Motion to accept with changes on the agenda to move 3b to under 4b: Shawn Winter, Acme Twp; Support, Rick Brown, East Bay Twp motion passes.
- 3) Old Business
 - a) Business locator data review
 - o Expected to finalize the employment/business locator list by the end of the calendar year.
 - b) Access Management Assessment
 - o Mr. Woods presented the Draft AM Assessment to the committee for final input before presenting to the Board for formal approval. No major changes to the document, as presented, were suggested.
- 4) FY 2018 Work Programs
 - a) MDOT
 - i) Title VI plan
 - ii) Multi-modal infrastructure and facility inventory
 - iii) Continue evaluation of SE/EJ characteristics
 - Tom Doyle and Rob Maffeo from MDOT Lansing explained the FY18 work program and the individual work items and expected deliverables for each item.
 - o Mr. Doyle mentioned a "freight specialist" in Lansing that would be a good resource as part of the inventory phase.
 - Jim Johnson, LCRC and Tim Lodge, TC provided input on the challenges of the current federal funding levels for implementation projects in the urbanized area through the small urban program. Mr. Doyle mentioned that federal funding will likely double on an annual basis once TTCI reaches MPO status.
 - b) TTCI
 - i) Master Street Plan
 - John Sych, GTC presented an overview of the MSP, including it being a conceptual plan that achieves a balanced understanding of the land use/transportation connection. This includes looking at build-outs of each community and establishing which datasets would be effective to use as a means to quantify information.
 - Mr. Woods anticipates that a basic workable framework of the document will be presented at the December meeting.
 - The "Vital Streets Plan" in Grand Rapids was mentioned as a good reference
- 5) Member Comments/Discussion of future agenda items
 - a) Future meeting locations
 - The next Tech committee meeting will be 1:30pm, 12/21 at the GTC building 3rd floor training room.
- 6) Adjourn
 - 2:48 by Chair Tim Lodge, TC

Tach Comm needing

10-19-17

Dim Carrythers
Tim Lodge
Shown Winter
Tim Johnson
Johnson
John Sych
Fick Brown
Town Doyle
Robert Maffer

City of Traverse GA,

Acme Twp

Leelanau CRC

GT County PLANNING

East Bay Twp

MDOT Statewilling,

MOOT - SUTA



600 E Front Street, Suite 104, PO Box 506 Traverse City MI 49685-0506 (231) 929-5000 ● 1-800-692-7774 ● FAX (231) 929-5012 traversetransportation.org



The mission of the Traverse Transportation Coordinating Initiative (TTCI) is to provide coordinated leadership and direction for the development and conduct of the continuing, cooperative & comprehensive transportation planning process for the Traverse City urban area.

TTCI Executive Board MEETIG MINUTES Tuesday, November 7, 3:00pm

Networks Northwest Offices

2nd Floor, Conference Room #3

600 E. Front Street, Traverse City, Michigan

- Roll Call
 - Chair, Jim Carruthers TC
 - Vice Chair, Jim Cook GTCRC
 - Chuck Korn, Garfield Twp
 - Jay Zollinger, Acme Twp
- Approval of Agenda/Meeting Minutes
 - Motion to accept as presented: Jay Zollinger; Support, Jim Carruthers
- TTCI MDOT Work Plan
 - i. Work items schedule
 - Mr. Woods prioritized the work items as required by MDOT, to be completed through the fiscal year. Included is the continuation of employment and business location data collection.
 - Jay Zollinger recommended looking into utilizing NMC resources for data collection and existing statistics.
- TTCI Local Work Plan
 - i. FINAL Access Management Assessment (attached)
 - Mr. Woods will include regional crash data trends for both the Bayshore Corridor and South Airport Rd. in the appendix. The Assessment will be presented before the full Board for acceptance at the 11/21 meeting.
 - ii. 2018 Work Program Master Street Plan
 - Jay Zollinger recommended including possible "turn-out" locations for public transit stops and other types of transit infrastructure needs in the document.
 - a. Jim Cook mentioned that the GTCRC is researching and will develop standards for transit stops in the right-of-way.
- Discussion of November 21st Board of Directors meeting agenda
 - i. FY 2018 Membership dues
 - Dues are proposed to remain unchanged for FY 2018, with invoices expected to be delivered by January, 2018.
 - The TTCl is still seeking payment from Grand Traverse County for FY 2017 activities
 - ii. Transportation Event 2018
 - Mr. Woods suggests discussion of holding the region-wide event in March at the GTC building.
- Adjourn
 - 4:23pm by Chair Jim Carruthers, TC

This meeting is open to all members of the public. If you are planning to attend the public meeting and require special assistance, please contact Mike Woods (231-929-5056) at least two days before the scheduled meeting date.

Traverse Transportation Coordinating Initiative (TTCI) Bayshore Corridor and South Airport Rd. Access Assessment



US-31



South Airport Rd.





TTCI Access Assessment TABLE OF CONTENTS

Executive Summary	5				
Existing Conditions7					
- Roadway Characteristics					
- Land Use/Zoning					
- Bayshore Corridor (M-72/US-31/M-22)8					
o Acme Township8					
o East Bay Township1	1				
o Traverse City14	4				
o Elmwood Township					
- South Airport Rd. (Garfield Township)	1				
Regional Implementation24	4				
Appendix	5				
- Benfits of Access Management					
- Consolidated Zoning Map26					
- Access Zone Map					
- Bayshore Corridor-wide crash trends					
- South Airport corridor-wide crash trends					

THIS PAGE LEFT INTENTIONALLY BLANK

Executive Summary

The Traverse Transportation Coordinating Initiative (TTCI) is the coordinating body for representatives from communities and implementing agencies within the census designated Traverse City urbanized area to discuss future transportation projects, real and potential, under a Metropolitan planning organization (MPO) format. This includes studying various challenges associated with east/west travel throughout the region by assessing potential new connections and studying access/travel demand management issues along dense corridors such as the Bayshore Corridor (US-31/M-72/M-22) and South Airport Rd.

Due in part to the Traverse City area's steady permanent and seasonal population growth, and in order to seek an optimal balance of mobility, economic development and character, TTCl's Board of Directors have identified Access Management as an important issue that contributes to these challenges – especially that of East/West mobility throughout the region.

In 2016, the TTCI commissioned a statistically significant transportation mobility perception survey focused on perceived east/west mobility through the urbanized area. The results of the survey will assist the TTCI Board and other transportation entities in prioritizing corridors to study, analyze, and ultimately in the preparation of strategies and alternatives based on effectiveness, efficiency, funding, value, community desire and other agency goals. The research secured quantitative information from residents as stakeholders in this initiative, providing information to aid the Board in evaluating transportation improvement strategies. Among some of the findings include:

- A total of 413 surveys completed, proportionate to the Urbanized Area, for an approximate +/- 4.81% margin of error and a 95% confidence level for the area as a whole.
- The vast majority of respondents (95%) reported they are a Year-Round Resident, residing in the area 10 12 months out of the year.
- The single largest group of respondents (35%) indicated they most frequently travel along the Bayshore Corridor (M-72/US-31/M-22), while an equal number (22%) cited 8th Street and South Airport and 19% cited Hammond/Keystone/Beitner.

The TTCI Access Management assessment highlights two (2) of the region's most travelled east/west corridors - Bayshore Corridor (M-72/US-31/M-22) and South Airport Rd. The assessment includes an analysis of driveway spacing, crash locations and local zoning ordinances.

A formal Access Management planning process is recommended to address specific implementation and mitigation techniques that coincide with local and regional land use goals in these corridors.

THIS PAGE LEFT INTENTIONALLY BLANK

Existing Conditions

Roadway

This section defines the existing conditions along the length of the Bayshore Corridor by municipality, including roadway characteristics, crash history from 2011-2016 and access conditions. Access conditions highlight the spacing between adjacent driveways and intersections and influence the amount of crashes in a corridor. This is because both driveway and street intersections create conflicts between vehicles on the roadway and vehicles entering or leaving the roadway. MDOT has adopted spacing guidelines (below) for state highways as have many county road commissions for roads under their jurisdiction. Some local units of government have adopted spacing standards for state trunklines and/or county roads as well as for local roads and streets not subject to state or county road guidelines. (MDOT Access Management Guidebook).

Posted Speed	Min. Access Spacing (in feet)		
Limit (MPH)	between Adjacent Access Points		
25	130		
30	185		
35	245		
40	300		
45	350		
50	455		

Below represents adjacent driveway spacing standards. Distance between driveways were measured in GIS using aerial photos as reference. The vast majority of driveways on the corridor in each municipality currently do not meet the recommended minimum access spacing between commercial driveways.

Meets MDOT minimum access spacing (ft.) between adjacent access points					
M-72/US-31/M-22	Yes	No	Length of Corridor (mi)		
(Bayshore Corridor)					
Acme	14%	86%	2.76		
East Bay	19%	81%	2.62		
Elmwood	38%	62%	1.26		
Traverse City	39%	61%	3.74		
South Airport Rd.					
Garfield Township	11%	89%	4.9		

Example of how spacing was measured (Acme Twp.)



Density of driveways or

number

of driveways on both sides of the road is important because crash rates increase dramatically as the number of driveways per mile increase. The number of driveways allowed per lot is

established by local government regulations, and/or at the discretion of state or county road authorities. Whenever possible, communities and road authorities should limit the number of driveways per lot. This can be done through restrictions within the zoning ordinance and by using other techniques like shared access, or frontage or rear access drives (MDOT Access Management Guidebook). Maps were created for each municipality which locates the potential for shared access or service drive implementation measures based on existing physical conditions only.

Land Use/Zoning

Traffic operations on any corridor are influenced by a variety of factors including land use. Each type of land use creates traffic that adds to the exiting though traffic along the highway. For example, a typical single family home may generates approximately ten vehicle trips per day, where a commercial use located on a similarly sized lot may generate as many as fifty or more trips in an hour (MDOT Access Management Guidebook). Existing and planned land uses and zoning along the corridor is critical in managing the overall level of service. See appendix for consolidated zoning map. Additionally, understanding current zoning ordinance language for each municipality will help identify common challenges and opportunities to improving access management corridor and region-wide.

Bayshore Corridor (M-72/US-31/M-22)

The section of State Trunkline traveling east/west through the Traverse City Urbanized area is commonly known as the *Bayshore Corridor* due to its physical proximity to the east and west arm of Grand Traverse Bay. The corridor is 11 miles in length and includes M-72 west of Lautner, US-31 from M-72 to M-22 and M-22 from M-72 to Cherry Bend Rd. According to MDOT, various segments of the corridor can experience up to 50,000 vehicles per day with posted speed limits ranging from 35 to 45mph on three, four and five lane segments of road. The Bay Area Transportation Authority (BATA) provides fixed schedule public transportation along the corridor through city and village loop connectors.

The Bayshore corridor provides service to major economic drivers of the region which includes densely spaced parcels primarily zoned for commercial/retail/office while other parcels consist of hotel/tourism businesses, regional institutions, recreation and residential use.

Acme Township

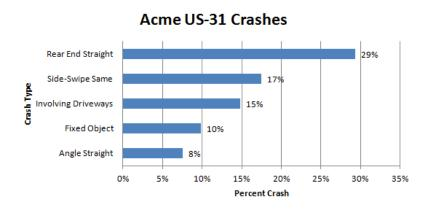
Roadway Characteristics

The eastern terminus of the Bayshore Corridor in the Census designated Traverse City Urbanized Area (TTCI region) begins just west of Lautner Rd. According to MDOT, daily traffic counts on the section of M-72 from Lautner to US-31 are just over 15,500, with a 55mph speed limit. Approximately 30,000 vehicles travel the section of the corridor between the M-72/US-31 intersection and Holiday Rd. daily. The speed limit is 45mph with 4-5 lanes of roadway throughout the township.

Crash History

Crash data from Roadsoft was used to identify the traffic crash histories for the entire 2.6 mile section of the Bayshore

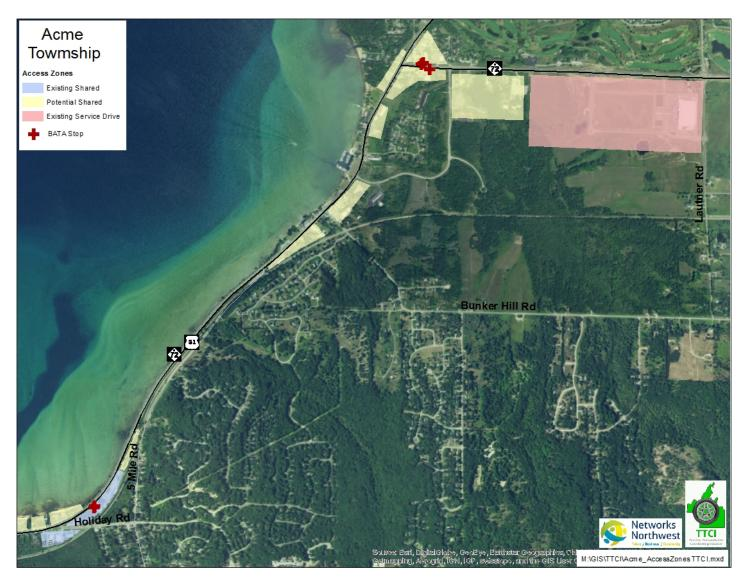
Corridor in Acme Township. According to the the five year study period, there were approximately 300 crashes that occurred on the 2.76 mile stretch of Bayshore Corridor in Acme Township. The top five crash types are indicated in the graph below. Nearly 30% were rear end crashes while over 17% involved a side swipe action. Close to 15% of crashes directly involved movement in and out of driveways along the corridor.



Access Conditions

The distance between driveways were measured in GIS using aerial photos for the 2.76 mile study area for Acme Township. Referring to MDOT access spacing requirements, based on the posted speed of the corridor, approximately **86% of non-residential driveways** on the Bayshore Corridor do not meet the minimum recommended spacing requirements for adjacent driveways and/or intersections.

The western edge of Acme Township's Bayshore corridor demonstrates existing shared access between adjacent properties and across municipal lines into East Bay Township. Closer to the US-31/M-72 intersection, there seems to be the potential for shared access with adjacent properties that are predominantly light commercial with ample parking. The recent land development west of Lautner Rd. already has service drive infrastructure in place to accommodate for future growth of the parcel.

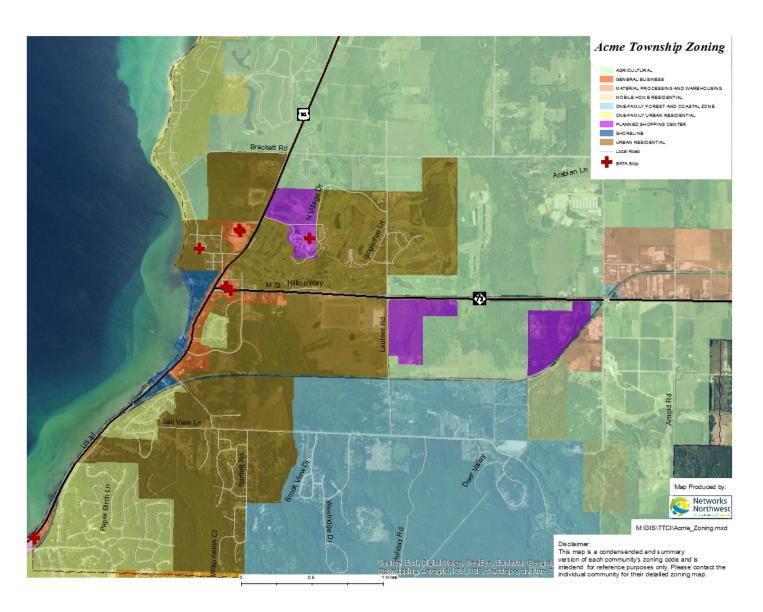


Land Use/Zoning

The eastern terminus of the Urbanized Area begins on M-72 west of Lautner Rd. and contains a regional shopping center that will also be a walkable, mixed-use, high density Town Center that includes residential units and is fully connected to public shoreline properties along the East Bay, the TART (Traverse Area Recreation and Transportation) trail system, and the Grand Traverse Resort and Spa. In order to achieve the seamless connection between public and private properties envisioned throughout the Town Center, a Form Based Code is proposed for the area surrounding the US-31/M-72 intersection.

The land adjacent to the intersection of M-72/US-31 is mostly developed with commercial/retail use and may experience high traffic volumes throughout the day. Moving westward, the corridor is a mix between adjacent commercial/retail use and then a large swath of undevelopable land from 5 mile Rd. to just east of Holiday Rd.

BATA services the M-72 park and ride located on the northeast corner of the M-72/US-31 intersection as well as Tom's, Bertha Vos School and the Grand Traverse Resort and Spa north of M-72.



Current Zoning Language – Access Management

7.2.8 SERVICE Drives

All land in a parcel having a single tax code number, as of the date of this amendment, fronting on highways U.S. 31 or M-72 shall be entitled to one driveway or road access per parcel from said highway. Parcels when subsequently subdivided shall provide access by subdivision roads, other private or public roads or by service drives. Notwithstanding the requirements of the Acme Township Subdivision Control Ordinance No. 80-1, the standards for service drives shall be as follows:

- a. Width: A minimum of 24 ft. with construction to Grand Traverse County Road Commission standards for base and thickness of asphalt.
- b. A minimum of fifteen ft. snow storage/landscaping area must be reserved along both sides of the service drive with the edge of the service drive located a minimum of fifteen ft. from the major thoroughfare right-of-way.
- c. All driveway radii shall be concrete curbs.
- d. The entrance to the service drive from a public road other than the major thoroughfare shall be at least 150 ft. from the centerline of the major thoroughfare to provide for adequate stacking and maneuvering.
- e. The service drive shall be a private road maintained by adjoining property owners or users who shall enter into a formal agreement together for the joint maintenance of the service drive.
- f. Landscaping along the service drive shall be determined by the Town Board. Installation and maintenance of landscaping shall be the responsibility of the developer or a property owners association.
- g. The Township Board shall review and approve all service drives to insure safe and adequate continuity of the service drive between contiguous parcels.

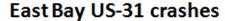
East Bay Township

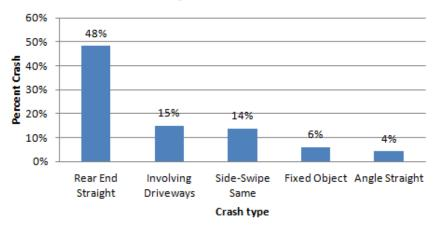
Roadway Characteristics

This segment of the Bayshore Corridor extends from approximately 750 ft. east of Holiday road westward to Airport Access Rd. According to MDOT, daily traffic counts range from over 19,000 to 34,000, with a 45mph speed limit and a 5 lane highway that includes a center turn lane throughout the corridor.

Crash History

Crash data from *Roadsoft* was used to identify the traffic crash histories for the 5.47 mile section of the Bayshore Corridor in the City of Traverse City. According to the five year study period, there were approximately 445 crashes that occurred on the stretch of road. The top five crash types are indicated in the graph below. Nearly half of all crashes were rear end crashes, while 15% directly involved moving in and out of driveways.





Access Conditions

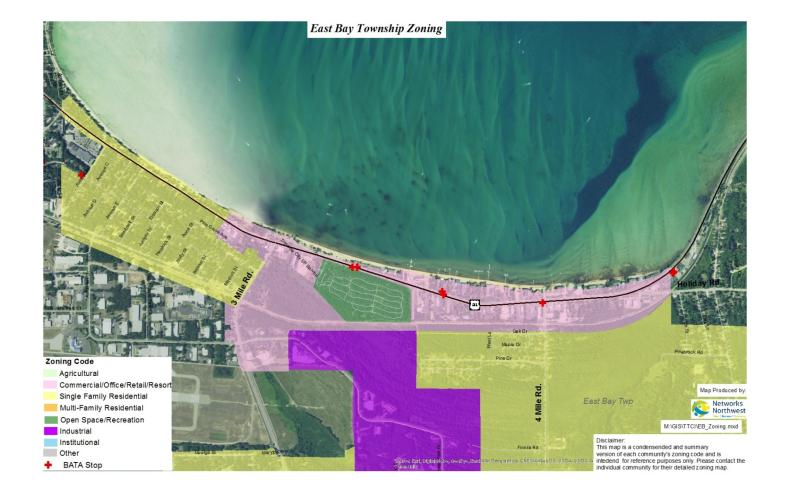
The distance between driveways were measured in GIS using aerial photos for the 2.62 mile study area for East Bay Township. Referring to MDOT access spacing requirements, based on the posted speed of the corridor, approximately **81% of non-residential driveways** on the Bayshore Corridor do not meet the minimum recommended spacing requirements for adjacent driveways and/or intersections.

A large swath of adjacent properties from east of the State Park to the Township limits exhibit existing shared access. The vast majority of the northern side of the corridor is comprised of seasonal resort use. It appears that there's only one example of shared access for adjacent properties on the north side of the corridor. The southern side of the corridor exhibits multiple examples of existing shared access with adjacent properties that are mostly restaurant and commercial use from the eastern limit of the township to just before the State park.



Land Use/Zoning

Most of the land directly adjacent to the Bayshore Corridor is urbanized and zoned commercial/office/retail/resort with a large prevalence of seasonal resort businesses on the north side of the corridor and restaurants/family dining on the south side. Traverse City State park is situated half-way through the corridor and is routinely booked to capacity during the summer season. The western portion of the corridor contains mostly low density single family residential. BATA provides service throughout this segment of the corridor with stops at the State Park, Economy Inn, 3 Mile Rd. and the Woodcreek business area.



Current Zoning Language - Access Management

SECTION 224 ACCESS CONTROL MEASURES

These provisions for traffic control shall be applicable for land uses, buildings and structures fronting on the following roads: all hereinafter referred to as major thoroughfares;

- 1. MAJOR THOROUGHFARES INCLUDED WITHIN THIS SECTION:
 - a. Three Mile Road; from Munson Avenue/US-31 North, south to Cherry Ridge Drive.
 - b. Hammond Road; between Townline Road and two thousand (2,000) feet east of the Four Mile Road and Hammond Road intersection.
 - c. South Airport Road.
 - d. Parsons Road.
- 2. DEFINITION for SERVICE DRIVES: A service drive shall be a front or rear interconnection between parcels, and may include the maneuvering lane within a parking lot. A service drive is not a private road. All existing and future parcels, if required to proceed through Section 820; the Site Plan Review process or the issuance of required permits, shall contain a service drive, unless the applicant can demonstrate that the access plan is not feasible from a public safety, engineering, traffic flow, or natural features respect. If the Planning Commission makes a determination that a service drive for a future parcel is not feasible, the applicant shall be entitled to a driveway onto the major thoroughfare.

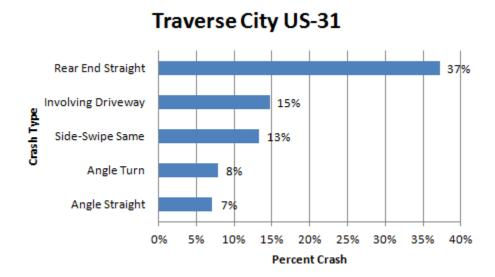
City of Traverse City

Roadway Characteristics

This section of the Bayshore Corridor extends from Airport Access Rd to M-72. According to MDOT, daily traffic counts range from 22,500 to approximately 48,000, with a 35mph speed limit and a 4 lane highway that transitions into a 4 lane boulevard west of Railroad Ave.

Crash History

Crash data from *Roadsoft* was used to identify the traffic crash histories for the 3.74 mile section of the Bayshore Corridor in the City. According to the five year study period, there were approximately 661 crashes that occurred on this section of the corridor. The top five crash types are indicated in the graph below. The vast majority of all crashes were rear end crashes, while 15% directly involved moving in and out of driveways. Approximately 20% of all crashes on this section of the corridor resulted in an injury.



Access Conditions

The distance between driveways were measured in GIS using aerial photos for the 3.74 mile study area for the City of Traverse City. Referring to MDOT access spacing requirements, based on the posted speed of the corridor, approximately **61% of non-residential driveways** on the Bayshore Corridor do not meet the minimum recommended spacing requirements for adjacent driveways and/or intersections.

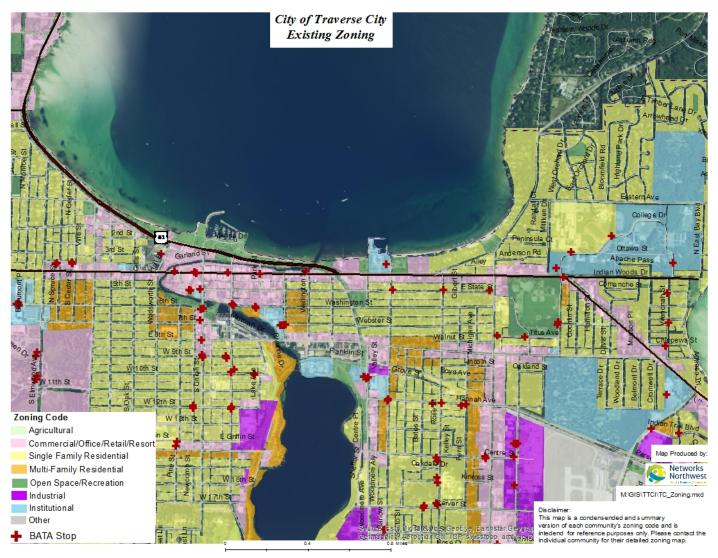
Most of the access conditions in the City were assessed between 8th street and Hope St. The corridor transitions into a 4 lane divided boulevard with limited access and by in large meet MDOT's access spacing requirements. The segment of the corridor between Garfield Ave. and Hope St. indicates a service drive already exists, however technically it is an alley maintained by the City which grants access to adjacent businesses. The section of corridor between Davis St. and Eighth St. contains adjacent properties that are mostly hotels with ample parking spaces and may already possess the infrastructure to support and advance cross access connections.



Land Use/Zoning

This section of the Bayshore Corridor is densely developed and lined mostly with zoned commercial/office/retail/resort businesses. Additionally, the corridor provides service to major regional institutions and recreation areas such as Munson Healthcare facility, Northwest Michigan College and Maritime training, Grand Traverse Civic Centre and Clinch park marina and beach.

BATA provides service throughout this segment of the corridor including NMC, Haggerty center, Civic Center and the Senior Center. There are also multiple residential neighborhood stops directly adjacent to the corridor.



Current Zoning Language – Access Management

According to the City's zoning ordinance, the minimum standard for driveway spacing allows for a significantly reduced distance to adjacent driveways and intersections when compared to the MDOT standard.

CHAPTER 1374, Circulation and Parking - 1374.04 DRIVEWAYS AND ACCESS REQUIREMENTS.

- (a) Intent. It is the intent of this section to regulate the number, location and spacing of driveway entrances to public streets from private property and to encourage the joint use of driveways and alternative access ways wherever possible so as to minimize the frequency of traffic conflict points, increase safety and protect the traffic carrying capacity of arterial and collector streets.
- (b) Restrictions. After the effective date of this Zoning Code:
- (1) No new driveways are permitted on a new primary arterial or new collector street.

CIRCULATION AND PARKING 203 2015-B Replacement

(2) No new driveways are permitted from streets in the C-4 District, except to service parking areas on properties that do not have access to an alley provided the standards in Section 1346.01 are met.

If a driveway enters a street classified as:	And the intersecting street is classified as:	Minimum spacing for driveways entering a lane approaching the intersection (feet):	Minimum spacing for driveways entering a lane leaving the intersection (feet):
Access	Access, collector or		
	arterial	15	15
Collector	Access, collector or		
	arterial	50	50
Arterial	Access	50	50
Arterial	Collector	50	50
Arterial	Arterial	50	50

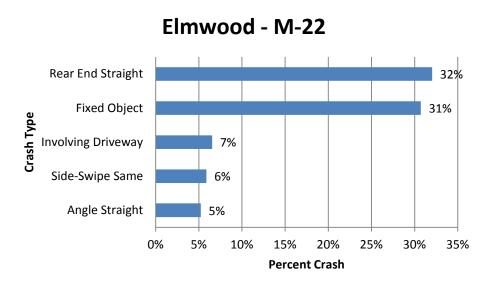
Elmwood Township

Roadway Characteristics

This western terminus of the Bayshore Corridor extends from M-72 to Cherry Bend Rd. in Elmwood Township, Leelanau County. According to MDOT, daily traffic counts are in the 20,500 range on a 40mph speed limit and a 2 lane highway with center turn lane.

Crash History

Crash data from *Roadsoft* was used to identify the traffic crash histories for the 1.26 mile section of the Bayshore Corridor. According to the five year study period, there were approximately 153 crashes that occurred on this section of the corridor. The top five crash types are indicated in the graph below. The majority of all crashes were rear end and fixed object crashes, at 32% and 31% respectively. Nearly a quarter of all crashes on this section of the Bayshore corridor resulted in an injury.



Access Conditions

The distance between driveways were measured in GIS using aerial photos for the 1.26 mile study area for Elmwood Twp. Referring to MDOT access spacing requirements, based on the posted speed of the corridor, approximately 62% of non-residential driveways do not meet the minimum recommended spacing requirements for adjacent driveways and/or intersections.

Most of the access conditions in the Township were assessed between M-72 and Grandview Rd. North of Grandview to Cherry Bend Rd. consists mostly of residential driveways. Adjacent properties on either side of the corridor between M-72 and Carter Rd. demonstrate the potential for shared access. Physical land exists to potentially construct a service drive behind the block of adjacent properties from near Rannie St. to Brewery Creek Ln. Adjacent properties from Brewery Creek Ln to Grandview demonstrate both existing shared access and a service drive.

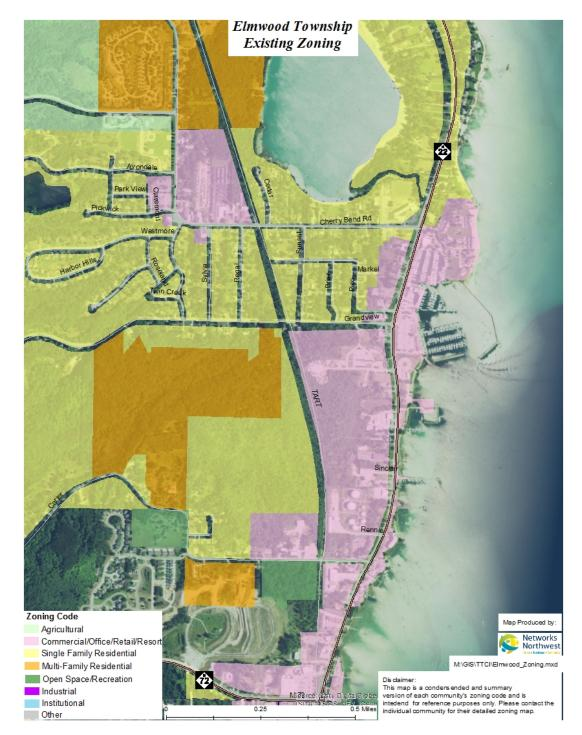


Land Use/Zoning

M-22 Elmwood Township is the primary north-south road which provides service to the commercial and light industrial business district of Greilickville from the city of Traverse City border north to Cherry Bsnd Road. Numerous subdivisions are located on the west side of M-22 along this stretch of road, specifically single family residential developments along the southern edge of Cherry Bend Road.

Additionally, M-22 in Elmwood Township is the primary gateway or funnel through which the overwhelming majority of motor vehicles enters and exits Leelanau County and provides service to agricultural and recreation tourism, as well as employment commuting to and throughout the County.

BATA currently has one stop located at Cherry Bend Rd at Leelanau Studios and is part of Rout 10 – Suttons Bay/Northport Village Loop.



Current Zoning Language - Access Management

SECTION 3.19 NORTH-SOUTH TRANSPORTATION LINK CORRIDOR REGULATIONS, SECTION 3.19.1 INTENT

To establish regulations on the property fronting on the route of the North-South Transportation Link as shown on the Elmwood Township Master Plan and as established by the Leelanau County Road Commission to provide a safe flow of traffic on such route, and to ensure that the capacity of the proposed road is maintained, and to reduce the number of driveways entering directly onto the proposed road to an acceptable level.

SECTION 3.19.4 LOT FRONTAGE

Lots created by other than a subdivision established under the Subdivision Control Act of 1967 shall have a frontage width along the right-of-way of the Transportation Link of not less than 400 feet and with not more than one driveway per lot. Lots platted under the Lot Division Act of 1997 or Condominium Subdivision, as regulated by this Ordinance, shall have lots restricted to interior roads and shall have a lot width as established for the Zoning District in which located. Subdivisions shall have not more than one access per subdivision except a second access may be allowed if it is not closer than nine hundred-ninety (990) feet to the first.

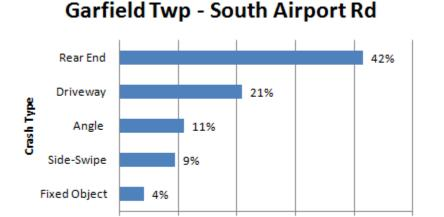
Garfield Township

Roadway Characteristics

South Airport Rd. is approximately 4.9 miles long and stretches across the urbanized area's southern/central region. For the purposes of this assessment, the corridor begins at 3 Mile Rd. and ends at Division St (US-31). According to the Grand Traverse road Commission, daily traffic counts range from 10,500 to approximately 13,500, with a 45mph speed limit and multiple lane transitions including 2 lane, 2 lane with center turn lane, 4 lane divided highway and 4 lane with center turn lane.

Crash History

Crash data from *Roadsoft* was used to identify the traffic crash histories for the 4.9 mile section of South Airport Rd. During the five year study period, there were approximately 508 crashes that occurred on this section of the corridor. The top five crash types are indicated in the graph below. The vast majority of all crashes were rear end crashes, while 21% directly involved moving in and out of driveways.



0%

10%

Access Conditions

The distance between driveways were measured in GIS using aerial photos for the 4.9 mile study area for Garfield Twp. Referring to MDOT access spacing requirements, based on the posted speed of the corridor, approximately **89% of non-residential driveways** on South Airport Rd. do not meet the minimum recommended spacing requirements for adjacent driveways and/or intersections.

20%

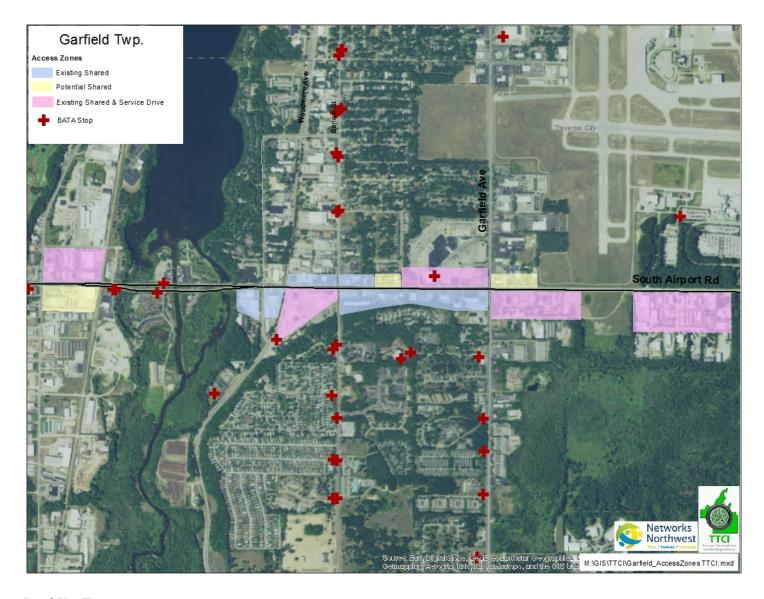
30%

Percent Crash

40%

50%

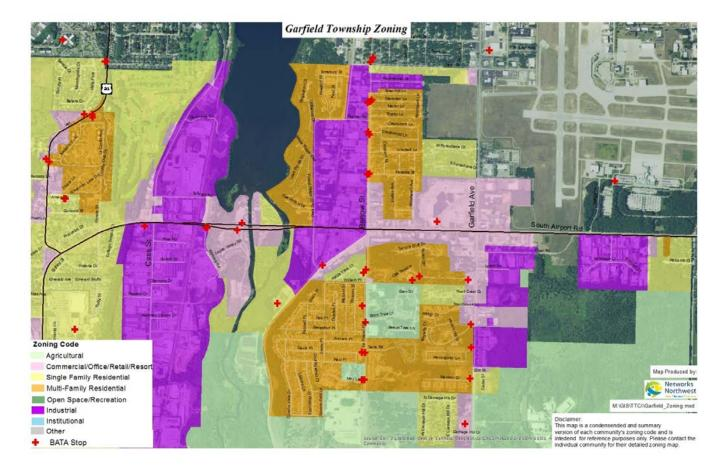
Most of the access conditions in the Township were assessed between Airport Access Rd. and Cass Rd. West of Cass Rd. the corridor transitions into a 4 lane highway with center turn lane and limited access, which by in large meet MDOT's access spacing requirements. The section between Garfield Ave. and Barlow St. indicates existing shared access for approximately 1 mile on the south side of the corridor. There are multiple examples in the assessed segment of South Airport Rd. of adjacent properties that contain a service drive and exhibit shared access as indicated in purple.



Land Use/Zoning

South Airport Rd. is urbanized and densely developed with mostly zoned commercial/retail and industrial businesses including two regional malls, big box stores and manufacturing businesses. Additionally, the corridor provides service to Cherry Capital Airport, a major regional airport. South Airport Rd. also services as a critical corridor for east/west commuting mobility with traffic congestion peaking during rush hour on a weekday.

BATA provides service to multiple major commercial/retail centers including but not limited to Cherryland Center and Logan's Landing; office/medical facilities and residential neighborhoods directly adjacent to the corridor.



Current Zoning Language - Access Management

The Zoning Ordinance does not include overarching access management regulations but there are some provisions within other regulatory sections. Much of the existing development along major arterials is built in a strip pattern with multiple access points. According to the Township's Thoroughfare Plan, "The creation of new lots fronting directly on such roads (major arterials) is considered inappropriate and unacceptable."

SECTION 321 C-H (HIGHWAY COMMERCIAL) - D. SITE DEVELOPMENT REQUIREMENTS (2) External Access

All site plan proposals submitted under the requirements of the Highway Commercial District shall provide for the proper handling of traffic on the highway, frontage road, or street giving access to the district. No access by motor vehicles other than stated herein shall be permitted to a minor or residential street. All points of entrance or exit for motor vehicles shall be no closer than fifty (50) feet from the intersection of the right-of-way lines of two streets. When a Highway Commercial District is located adjoining or within one-half (½) mile of an existing or proposed state or interstate limited access highway interchange, the Planning Commission shall determine that an acceptable traffic safety relationship exists between the owner's or lessee's site plan and the design of the state or interstate facility. The proposed site development within the Highway Commercial District shall not be so located and designed so that unsafe traffic congestion results on the interchange facilities of the limited access highway.

(4) Service Roads

In order to achieve a well-planned center, the Planning Commission may require access to the business facilities from an interior service road at least twenty-four (24) feet wide which shall be established in order to provide the major means of access to the planned commercial area. The site plan layout shall be such that access to commercial center parking lots shall be from the interior road and not from the major thoroughfare. In those instances where the Planning Commission finds that an extensive number of ingress or egress points may occur with relation to major thoroughfares, they may require roads twenty-four (24) feet width paralleling said thoroughfare and, in addition, may require the development of parking so that contiguous lots on abutting properties will allow traffic circulation from one property to another without re-entering the public thoroughfare.

Regional Implementation

The Bayshore corridor and South Airport Rd are the two most travelled east/west routes through the urbanized area and have a significant effect on the regional economy. Due to the extent that both corridors are essentially built to capacity, and the limitation due to geography in the region, there is little to no opportunity to "build out" of congestion. However, access management tools exist to help mitigate these congestion issues and require coordination and timely communication between communities within the TTCI and MDOT for the Bayshore corridor and Grand Traverse Road Commission for South Airport Rd.

Regulatory tools, such as access management standards, overlay districts and design standards are typically derived from a local growth policy or state transportation management policy. Initiatives for access management policies can also be included into long-range transportation plans or written as recommendations for thoroughfare plans and community master plans. The following are examples of best practices to further address access management issues on a regional scale.

Best Practices for Regional Implementation

Model Overlay Zone

Create a model overlay zoning district that can be placed over the existing zoning regulations for all parcels with frontage along the Plan corridors or those within a defined distance of the centerline. An overlay zoning district provides special requirements that apply to property in addition to those of the underlying district regulations along portions of a public roadway.

- Amend the local zoning ordinances across the municipalities in both corridors to acknowledge special standards and review procedures
 - o Allow the model ordinance to provide the authority to modify standards on a case-by-case basis by incorporating site plan review
- Require traffic impact studies to be performed for larger developments that have the potential to generate significant volumes of traffic to evaluate the impact that a proposed development/redevelopment will have on the road system and identify mitigation to offset the impact.
- Identify changes to existing access points to improve safety and efficiency of the roadway corridors. These may include closure or consolidation of existing access points to improve spacing.
- Replacement of individual direct access points with access through rear service drives, cross access between parking areas, or shared driveway. See individual community "Access Zones" maps.
- Establish access standards to help maintain safety and efficiency while still providing reasonable access to adjacent land uses, and applied to both retrofit existing sites and to new developments.
 - Consideration of access issues as municipalities review development proposals, through improved coordination with MDOT, and through adoption of access management standards into the communities' zoning ordinances.

General Recommendations

- Coordinate land use planning decisions by establishing procedures for interaction between MDOT, Grand
 Traverse Road Commission and local officials to successfully integrate access management into local level
 planning.
- Have commissions, elected bodies, and members of the zoning boards of appeals aware of the benefits of access management and their role in its implementation.
- Review/establish access approval procedure for site plans, special land uses, subdivisions, etc.

Appendix

Benefits of Access Management

Access Management is a set of proven techniques that can help reduce traffic congestion, preserve the flow of traffic, improve traffic safety, prevent crashes, preserve existing highway capacity and preserve investment in highways by managing the location, design, and type of access to property.

Access management extends the function of a roadway while still assuring safe reasonable access to adjacent land uses. Poor access management is most obvious along major arterials that are lined with many narrow lots with driveways located close together. These often have relatively high traffic volumes and higher crash rates. Neither the land development nor the traffic problems on these roadways occurred overnight. But over time, the traffic problems grow and create a need for very expensive remedial improvements, that may only mitigate, rather than solve, the growth problems. Access management can not only help where remediation is the only option, but is most effective in preventing future problems where intensive land development is planned along arterial roads.

Access management focuses on the number, location and design of driveways as they relate to the following elements within the road right-of-way: travel lanes, medians, by-pass lanes, dedicated turn lanes and signal operations. On the land use side of the road right-of-way, driveway location considerations can include: internal site design and circulation, shared driveways, connected parking areas, frontage and/or rear access roads, building setback, and sign design and placement. Special consideration must also be given to meeting the needs of pedestrians, bicyclists, the handicapped and bus riders as well.

Successful access management requires cooperation between property owners, local land use authorities, and local, county and state transportation agencies in order to provide safe access to private property and protect the public's investment in roads.

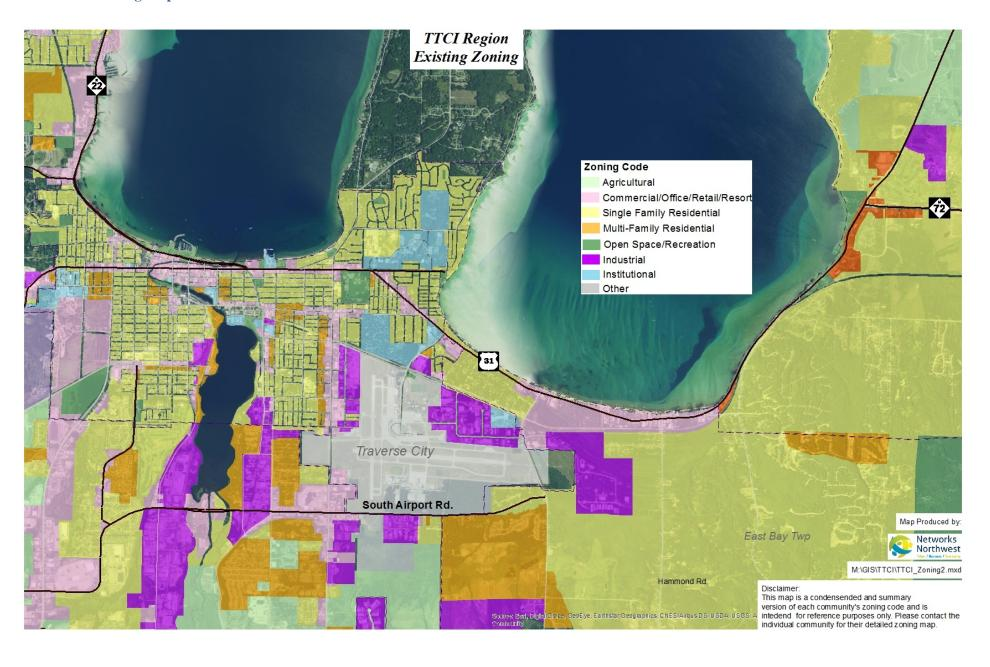
A planning process that links access management principles with land use and corridor planning is the best way to look at the big picture and ensure appropriate relationships between present and future needs. Access management is implemented through review of development proposals under local zoning and subdivision regulations, as well as during the driveway permit process administered by local, county or state road authorities. It is also implemented through improvements to roadway design and specific capital improvement projects on targeted corridors with adopted access management or corridor improvement plans.

Access management can provide several benefits to motorists, pedestrians, bicyclists, and land uses along corridors including:

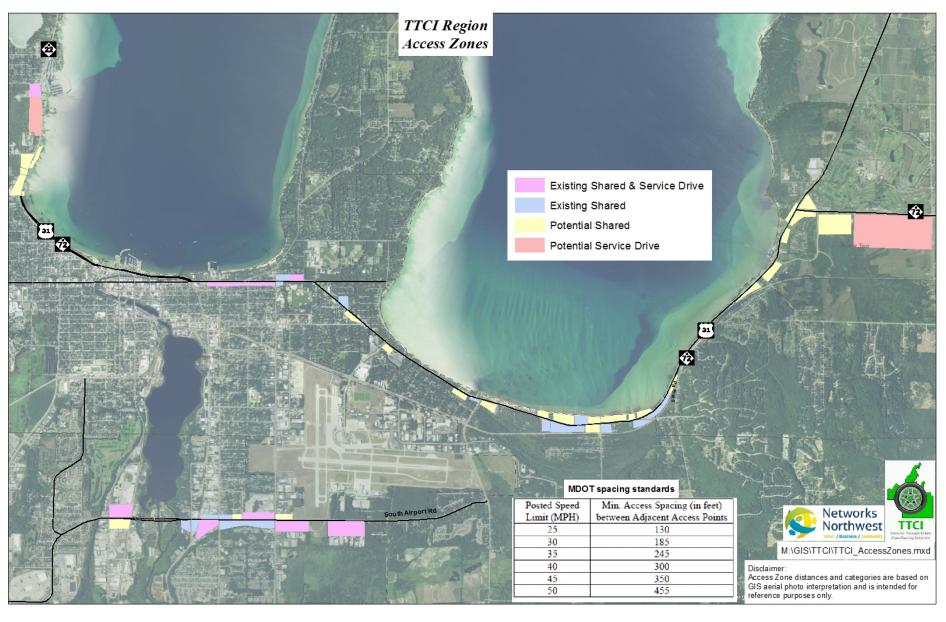
- Access point control
- Access/connection type
- Enhanced overall mobility and reduced congestion
- Expanded travel mode choices
- Corridor planning for land use and transportation
- Preservation of the integrity of the corridor

(MDOT Access Management Guidebook).

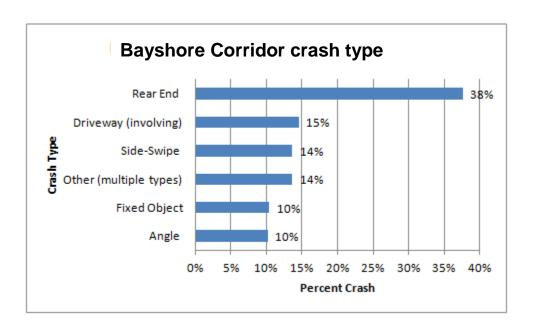
Consolidated Zoning Map



Access Zone map

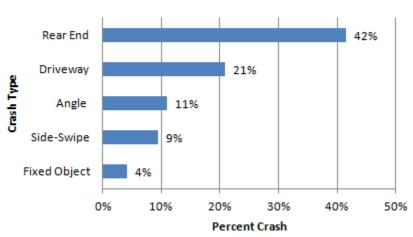


Bayshore Corridor-wide crash data trends (2011 – 2015)



- Over 1,150 crashes occurred on the Bayshore Corridor study area in five years
- Six (6) fatalities including one involving a pedestrian
- Forty-two percent (42%) of all injury causing crashes were due to a Rear-end type crash
- Nineteen percent (19%) of all injury causing crashes directly involved driveway/curb-cuts
- Majority of crashes occurred in the daytime (79%) on dry road conditions (58%) and non-inclement weather (73%)
- Seven to ten percent (7% 10%) of crashes occurred between the hours of 10:00am 5:00pm.
- A slight majority of crashes occurred in winter (Dec-Feb) at 32% followed by summer (Jun-Aug) at 29%.





- Nearly 900 crashes occurred on South Airport Rd. study area in five years
- Forty-six percent (46%) of all injury causing crashes were due to a Rear-end type crash
- Nineteen percent (19%) of all injury causing crashes directly involved driveway/curb-cuts
- Majority of crashes occurred in the daytime (84%) on dry road conditions (54%) and non-inclement weather (73%)
- Eight to fourteen percent (8% 14%) of crashes occurred between the hours of 12:00pm 5:00pm.
- A slight majority of crashes occurred in winter (Dec-Feb) at 32% followed by autumn (Sep-Nov) at 25%.